

# RURAL TRANSPORTATION IMPROVEMENT PROGRAM 2023-2026

El Paso District Virtual Public Meeting March 2022



#### **Agenda**

- 1 Safety Minute
- 2 El Paso District & its boundaries
- 3 The Rural Transportation Improvement Program (TIP)
- 4 How the Rural TIP Impacts You
- 5 How Projects are Selected for the Rural TIP
- 6 Projects by County
- 7 Funding
- 8 Next Steps



# **Christopher Weber**

Alpine Area Engineer, TxDOT

November 7, 2000 was the last deathless day on Texas roadways.

Help us end the streak of daily deaths, Texas!

# #EndTheStreakTX

End the streak of daily deaths on Texas roadways.



Safety Never Stops!



#### **District Boundaries**

# New Mexico El Paso Hudspeth Culberson **Jeff Davis** Mexico Presidio **Brewster**

## El Paso District

#### **Rural Transportation Improvement Program (TIP)**



#### THE RURAL TIP

is list of all added capacity and regionally significant projects to be funded within a TxDOT District during the next four years, including those eligible for federal funding.

It can include projects for:











A Rural TIP project is anticipated to be funded within the next 4 years.

It shows regional agreement (communityregion-state) on the need of a project.

March 27, 2022 2023-2026 Rural TIP

#### **How the Rural TIP Impacts You**

The Rural TIP process includes opportunities to provide input on the priority of major projects that are listed on it.

Local and small projects around your community dealing with safety and access also get funding through the Rural TIP, for example:

Roadway improvements

Sidewalks

Bike lanes

Pavement repair or maintenance

New or improved signals

Turning lanes

By participating today, you are providing input on 76 projects!

You know your community best!

Tell us what project should come first and why



#### **How Projects are Selected for the Rural TIP**

Projects are identified and selected by evaluating existing and future needs based on:

current conditions and projections, statewide and regional plans, public input regarding transportation priorities

^ This would be you, right now!

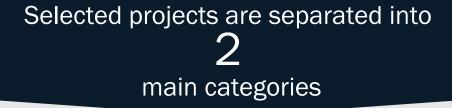








#### **How Projects are Selected for the Rural TIP**



#### 1. Regionally Significant Projects

Those with the appropriate scale or reach to be considered as standalone projects in a given program year have their own category.

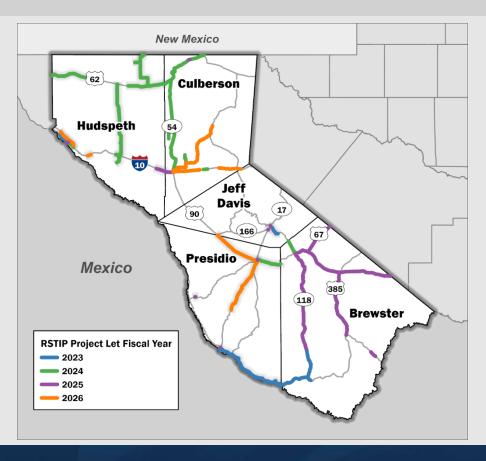
#### 2. Grouped Projects

Those without the scale to stand on their own are grouped into one of 11 subcategories and considered as a single line item in the list.



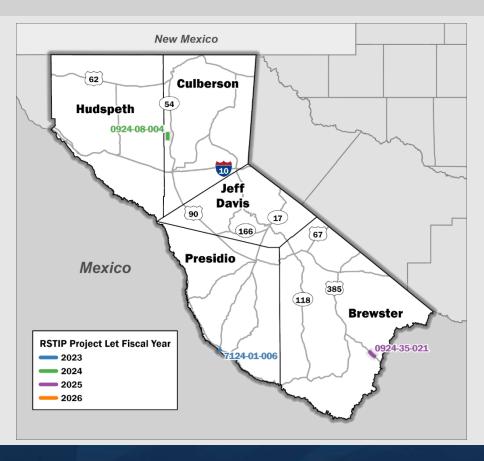
#### **All Project Lettings by Fiscal Year**





#### **Regionally Significant Projects by Fiscal Year**





#### Sierra Diablo Wildlife Management Area (WMA) - State Park Improvements

CSJ: 0924-08-004

**County: Culberson** 

**Description: Improve existing unpaved** 

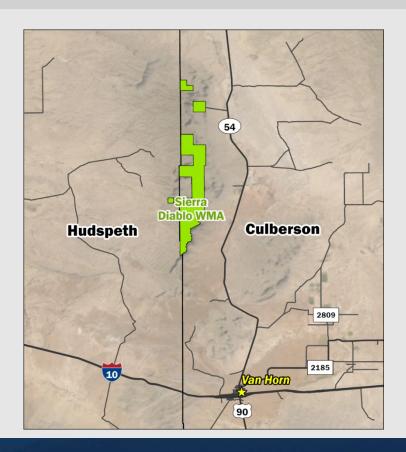
Wildlife Management Area (WMA) road with

additional road base material

**Limits: Within Sierra Diablo WMA** 

**Cost Estimate: \$700,000** 

**Estimated Let Date: May 2024** 



#### **Black Gap Wildlife Management Area (WMA) – State Park Improvements**



CSJ: 0924-35-021

**County: Brewster** 

**Description: Improve existing unpaved** 

Wildlife Management Area (WMA) road with

additional road base material

**Limits: Within Black Gap WMA** 

**Cost Estimate: \$300,000** 

**Estimated Let Date: September 2024** 



#### **Presidio Trade Processing Center Development**

CSJ: 7124-01-006

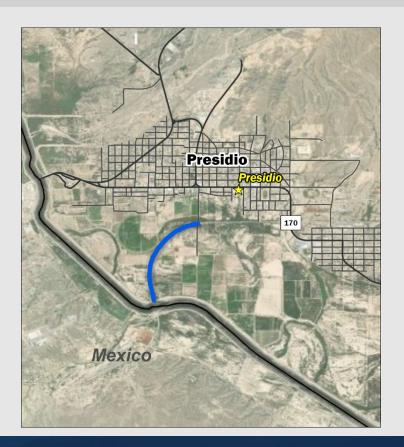
**County: Presidio** 

**Description: Construct Customs & Border Protection Facility for Rail Traffic** 

Limits: From Texas/Mexico Border on Rail Line to Intersection of CR 31/Rail Line

**Cost Estimate:** \$33,000,000

**Estimated Let Date: Spring 2023** 



#### **Defining Terms for Project Categories**

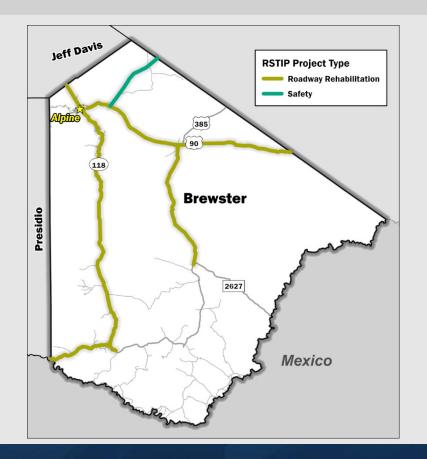


- Roadway Rehabilitation project examples include:
  - seal coat,
  - mill and overlay, and
  - Super 2.
- Bridge Rehabilitation project examples include bridge replacements and bridge approach adjustments.

Safety project examples include lighting, flashing signs, and sidewalks.

#### **Brewster County Projects by "Type"**

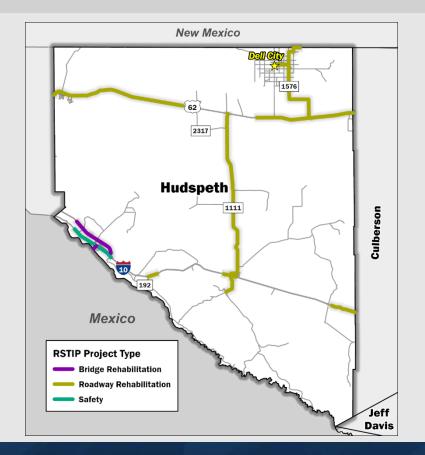




Project Type	CSJ(s)
Roadway Rehabilitation	0021-01-059 0021-01-060 0021-02-026 0021-03-026 0021-04-024 0021-05-020 0358-03-040 0358-04-019 0485-01-026 0485-02-018 0358-02-031 0358-05-018 0957-10-017 0498-01-015
Safety	0075-01-024

#### **Hudspeth County Projects by "Type"**

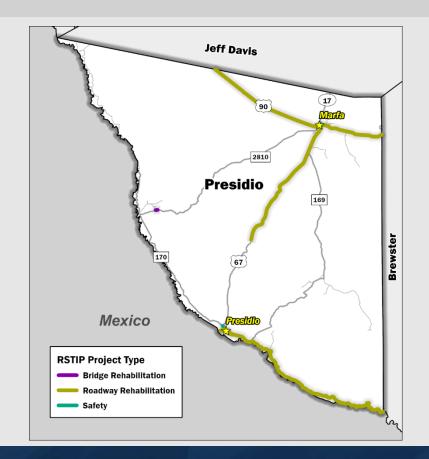




Project Type	CSJ(s)
Roadway Rehabilitation	0002-06-062 0002-10-039 0002-19-010 0374-04-036 0374-05-030 0374-07-030 1282-02-028 1282-03-010 2122-01-017 2122-01-018 2203-01-011 0374-07-027 0374-07-027
Bridge Rehabilitation	0924-19-004
Safety	0002-04-034 0002-04-035 2121-06-043 2121-06-052

#### **Presidio County Projects by "Type"**

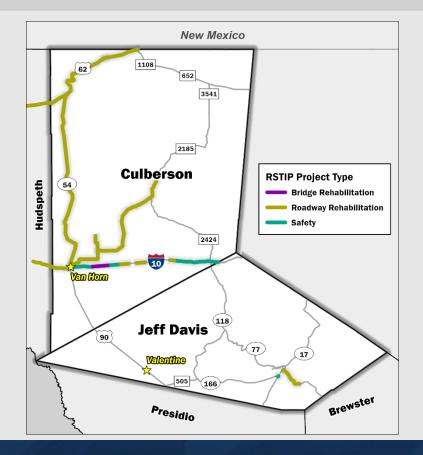




Project Type	CSJ(s)
Roadway Rehabilitation	0020-06-018 0020-07-032 0104-06-030 0104-07-027 0020-08-048 0104-11-008 0957-08-028 0957-09-021 0104-09-034
Bridge Rehabilitation	0924-07-021
Safety	0020-08-049 0104-05-027

#### **Culberson County/Jeff Davis Projects by "Type"**





Project Type	CSJ(s)
Roadway Rehabilitation	1158-01-011 1158-02-007 1158-03-007 1158-04-007 0002-11-061 0003-02-048 0003-03-049 0233-01-052 0233-02-036 0233-03-017 0233-04-015 0233-05-036 0374-08-026 2787-01-007 0003-01-064 0003-02-049 0003-03-050 0002-20-009 0020-01-021 0358-01-027
Bridge Rehabilitation	0003-01-058 0003-01-060
Safety	0104-03-041 0104-03-042 0233-01-053 0415-04-014

#### **Rural TIP Brewster County Projects**

Seal Coat

SH 118

Highway	Project Description	Limits From	Limits To	Let Fiscal Year
SH 118	Seal Coat	17.35 MI N FM 170	2.75 MI S FM 170	2023
FM 170	Seal Coat	PRESIDIO/BREWSTER COUNTY LINE	SH 118	2023
SH 118	Mill And Inlay	1.33 MI S OF RM 1837	0.383 MI N OF SH 233	2024
SH 223	Rehabilitate Existing Roadway	SH 118	0.03 MI S OF US 67	2024
US 90	Seal Coat	INTERSECTION OF US 67/90	7.3 MI S OF US 67/90	2025
US 67	Seal Coat	INTERSECTION OF US 67/90	ALPINE EAST CITY LIMITS	2025
US 90	Seal Coat	7.3 MI S OF US 67/90 INTERSECTION	AVENUE E IN MARATHON	2025
US 90	Seal Coat	AVENUE E IN MARATHON	13.6 MI E OF OF AVENUE E IN MARATHON	2025
US 90	Seal Coat	13.6 MI E OF AVENUE E IN MARATHON	18.1 MI E OF AVENUE E IN MARATHON	2025
US 90	Seal Coat	12.9 MI W OF PECOS	PECOS COUNTY LINE	2025

2023-2026 Rural TIP March 27, 2022

**COUNTY LINE** 

US 67/90

30 MI S OF US 67/90

2025

#### **Rural TIP Brewster County Projects (continued)**

Milled Centerline Rumble Strips

**US 67** 



US 67 / US 90 JCT

2025

**COUNTY LINE** 

## **Rural TIP Hudspeth County Projects**

Highway	Project Description	Limits From	Limits To	Let Fiscal Year
SH 20	Construct Paved Shoulders (1 - 4 Ft)	1 MI W OF ACALA RD	SH 148	2023
SH 20	Construct Paved Shoulders (1 - 4 Ft)	SH 148	0.25 MI E OF FM 192	2024
BI 10C	Seal Coat	1.64 MI W OF RM 1111	1.32 MI E OF RM 1111	2024
US 62	Seal Coat	HUDSPETH/EL PASO COUNTY LINE	14.1 MI E OF EL PASO COUNTY LINE	2024
US 62	Seal Coat	14.1 MI E OF EL PASO COUNTY LINE	2.9 MI W OF RM 2317	2024
US 62	Seal Coat	3.7 MI W OF FM 1437	HUDSPETH/CULBERSON CO LINE	2024
RM 1111	Seal Coat	US 62/180	IH 10	2024
RM 1111	Seal Coat	IH 10	4.709 MI S OF IH 10	2024
FM 1576	Seal Coat	STATE LINE	JCT OF FM 2249	2024
FM 2249	Seal Coat	JCT OF FM 1576	JCT OF FM 1437	2024
FM 1576	Seal Coat	JCT OF FM 2249	JCT OF US 62/180	2024
IH 10	Construct New Safety Rest Area	9 MI E OF EL PASO COUNTY LINE		2024

#### **Rural TIP Hudspeth County Projects (continued)**

Highway	Project Description	Limits From	Limits To	Let Fiscal Year
IH 10	Mill And Overlay / Safety Enhancements	5.346 MI W OF CULBERSON CL	HUDSPETH/CULBERSON CL	2025
US 62	Construct Super 2	3.715 MI W OF FM 1437	HUDSPETH/CULBERSON CO LINE	2025
US 62	Construct Super 2	3.715 MI W OF FM 1437	HUDSPETH/CULBERSON CO LINE	2025
US 62	Construct Super 2	3.715 MI W OF FM 1437	HUDSPETH/CULBERSON CO LINE	2025
cs	Replace Bridge And Approaches	(FT HANCOCK INTER BRIDGE) SH 20	INTERNATIONAL DEMARCATION LINE	2025
IH 10	Mill And Fill / Safety Enhancements	FM 34	2 MI E OF FM 34	2026
IH 10	Replace Rails At Bridges And Approaches	2.36 MI W OF ALCALA RD	1.30 MI W OF JCT SH 20	2026

## **Rural TIP Presidio County Projects**

Highway	Project Description	Limits From	Limits To	Let Fiscal Year
BU 67A	Roadway Rehabilitation	US 67 NORTH	US 67 SOUTH	2023
FM 170	Seal Coat	BU 67-A	21 MI SE BU 67-A	2023
FM 170	Seal Coat	21 MI SE BU 67-A	PRESIDIO/BREWSTER COUNTY LINE	2023
US 67	Mill And Inlay	SH 17 INTERSECTION	PRESIDIO / BREWSTER COUNTY LINE	2024
US 67	Safety Lighting At Intersection	AT US 90		2024
SH 17	Flashing Or Lead-Embedded Stop Signs	AT W LINCOLN ST	·	2024
US 67	Install Continuous Turn Lane	AT FM 170		2025
CS	Replace Bridge And Approaches	(ON PINTO CANYON RD)	AT ARROYO ESCONDIDO	2025
US 90	Seal Coat	JEFF DAVIS COUNTY LINE	14.1 MI S OF JEFF DAVIS COUNTY LINE	2026
US 90	Seal Coat	14.1 MI S OF JEFF DAVIS COUNTY LINE	SH 17	2026

## **Rural TIP Presidio County Projects (continued)**



Highway	Project Description	Limits From	Limits To	Let Fiscal Year
US 67	Seal Coat	JCT OF US 67/90	15.3 MI S OF JCT US 67/90	2026
US 67	Seal Coat	15.3 MI S OF JCT US 67/90	33.6 MI S OF JCT US 67/90	2026

## **Rural TIP Culberson County Projects**

Highway	Project Description	Limits From	Limits To	Let Fiscal Year
BI 10D	Concrete Intersection	0.11 MI N OF IH 10	0.05 MI S OF IH 10	2023
US 90	Concrete Intersection	830 FT S OF BI 10D (BROADWAY ST)	750 FT S OF IH 10	2023
IH 10	Seal Coat (Frontage Roads)	1.494 W OF MOON RD	0.150 MI W OF MOON RD	2024
IH 10	Seal Coat (Frontage Road)	BORRACHO STA	0.873 MI E OF BORRACHO STA	2024
US 62	Seal Coat	9 MI N OF SH 54	NEW MEXICO STATE LINE	2024
US 62	Seal Coat	SH 54	9 MI N OF SH 54	2024
SH 54	Seal Coat	US 62/180	31.142 MI N OF BI-10D	2024
SH 54	Seal Coat	31.142 MI N OF BI-10D	15.632 MI N OF BI-10D	2024
SH 54	Seal Coat	15.632 MI N OF BI-10D	4.598 MI N OF BI-10D	2024
US 62	Seal Coat	HUDSPETH/CULBERSON COUNTY LINE	US 54	2024
FM 2809	Seal Coat	FM 2185	4.943 N OF FM 2185	2024
IH 10	Replace Bridge And Approach Railing	0.3 MI E OF WILD HORSE RD	2.8 MI E OF WILD HORSE RD	2024
IH 10	Replace Rails At Bridges And Approaches	0.75 MI W OF WILD HORSE RD	2.25 MI E OF WILD HORSE RD	2024
US 62	Chevrons, Lighting, Rest Area, Drainage	8.85 MI W OF RM 652	8.87 MI W OF RM 652	2024

#### **Rural TIP Culberson County Projects (continued)**

Highway	Project Description	Limits From	Limits To	Let Fiscal Year
IH 10	Mill And Overlay / Safety Enhancements	HUDSPETH/CULBERSON CL	0.014 MI EAST OF US 90	2025
FM 2185	Seal Coat	SH 54	4.8 MI E OF FM 2809	2026
FM 2185	Seal Coat	4.80 MI E OF FM 2809	16.3 MI NE OF FM 2809	2026
FM 2185	Seal Coat	16.3 MI NE OF FM 2809	26.8 MI NE OF FM 2809	2026
FM 2185	Seal Coat	26.8 MI NE OF FM 2809	31.0 MI NE OF FM 2809	2026
IH 10	Mill And Overlay / Safety Enhancements	0.014 MI E OF US 90	13.3 MI E OF US 90	2026
IH 10	Mill And Overlay / Safety Enhancements	13.3 MI E OF US 90	15.4 MI E OF US 90	2026
IH 10	Mill And Fill / Safety Enhancements	400 FT E OF BORACHO RD	CULBERSON/JEFF DAVIS COUNTY LINE	2026

## **Rural TIP Jeff Davis County Projects**



Highway	Project Description	Limits From	Limits To	Let Fiscal Year
SH 118	Overlay Existing Road	APPROX 0.1 MI S OF FORT DAVIS	APPROX 6.5 MI S OF FORT DAVIS	2023
SH 17	Flashing Or LED-Embedded Stop Signs	SH 118		2024
SH 17	Flashing Or LED-Embedded Stop Signs	AT SH 118		2024
SH 166	Flashing Or LED-Embedded Stop Signs	AT SH 17		2024



# Adriana Rodriguez

**Transportation Planner, TxDOT** 

#### **Funding**

The Rural TIP is a fiscally constrained list of projects that functions as a budgeting tool for our District.

#### Funds can come from:

#### Federal Government

Through the Federal Highway and Transit Administrations

#### **TxDOT**

Through its Unified Transportation Program funding categories

#### Local governments

Who may be required to provide matching funds for federal monies

"Fiscally constrained TIP" means:

It is realistic in terms of the amount of funding available.

#### **Next Steps**



## In the Rural TIP Process

# Project Selection of the Rural TIP

TxDOT Districts and local governments define a proposed list of projects based on previous analysis




#### You are here!

Community Input
Public Involvement
efforts for the Rural TIP



With funding secured, project development and/or construction schedules can move a ahead.



#### **Rural TIP Coordination**

TxDOT compiles lists to produce a preliminary STIP



#### The Big Picture

TxDOT reviews each revised Rural TIP proposal and integrates them into the Statewide TIP



Rural TIP gets approved!

#### **Next Steps after the Virtual Meeting**

## **How to provide comments:**

- 1. You can fill out a comment card available on TxDOT.gov or you can voice or provide your comment during our call tonight. We would love to hear from you!
- 2. Mail a comment to:

Texas Department of Transportation
El Paso District, Attn: Rural TIP
13301 Gateway Blvd. West, El Paso TX 79928

3. Or email a comment to:

Rebecca.Reyes@txdot.gov, Attention: Rural TIP.

Remember to submit your comments by **April 15, 2022** to be included in the official summary of this meeting



#### **Next Steps after our Public Open Houses this week**

# **How to provide comments:**

- 1. If attending an in-person meeting, fill out a comment card today and leave it with staff
- 2. Mail a comment to:

Texas Department of Transportation El Paso District, Attn: Rural TIP 13301 Gateway Blvd. West, El Paso TX 79928

3. Or email a comment to:

Rebecca.Reyes@txdot.gov, Attention: Rural TIP.

Remember to submit your comments by **April 15, 2022** to be included in the official summary of this meeting

March 27, 2022 2023-2026 Rural TIP





#### **Please Share with Others**



Tuesday, March 29 at 4 p.m. to 6 p.m. CT

Van Horn Convention Center and Visitors Bureau

1801 A. West Broadway, Van Horn, Texas 79855

Wednesday, March 30 at 4 p.m. to 6 p.m. CT

Alpine Civic Center 100 North 13th Street, Alpine, Texas 79830

Thursday, March 31 at 4 p.m. to 6 p.m. CT

Presidio Activity Center 1400 East O'Reilly Street, Presidio, Texas 79845

Remember to submit your comments by **April 15, 2022** to be included in the official summary of this meeting